

REGIONAL TRANSPORTATION COMMISSION

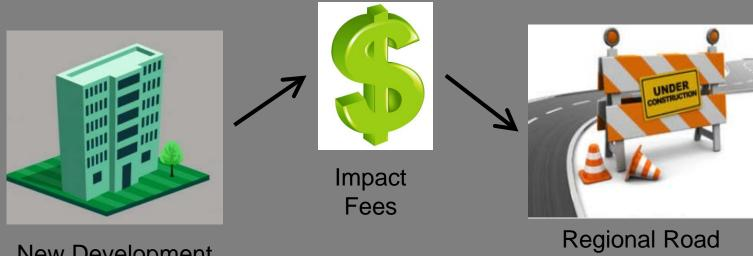
Metropolitan Planning • Public Transportation & Operations • Engineering & ConstructionMetropolitan Planning Organization of Washoe County, Nevada

6th Edition Regional Road Impact Fee Update

Capital Improvements Advisory Committee Washoe County September 3, 2019

What is the Regional Road Impact Fee **Program?**





New Development

Capacity Improvements

NRS 278B – Impact Fee Statute

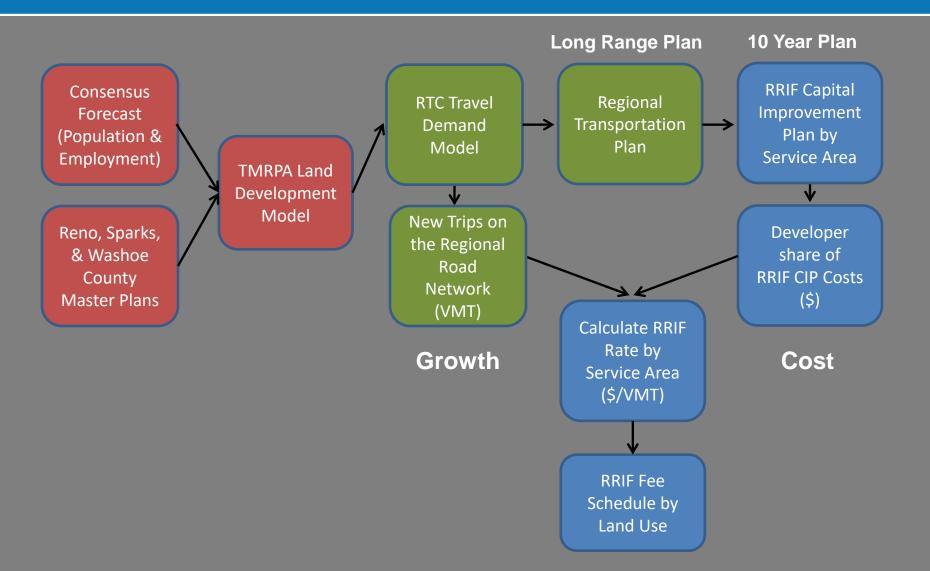


278B.150 - Capital Improvements Advisory Committee: Duties

- Land Use Assumptions
- Capital Improvement Plan
- Impact Fees
- RRIF General Administrative Manual

Regional Road Impact Fee Development





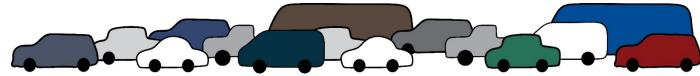
Example of a Development Area






Service Units Based on Land Use

Measured in Vehicle Miles Travelled (VMT)



Regional Transportation Plan





Region-Wide Long Term Transportation Investments

Your RTC. Our Community. Amended August, 2018

Regional Road Impact Fee Capital Improvement Plan



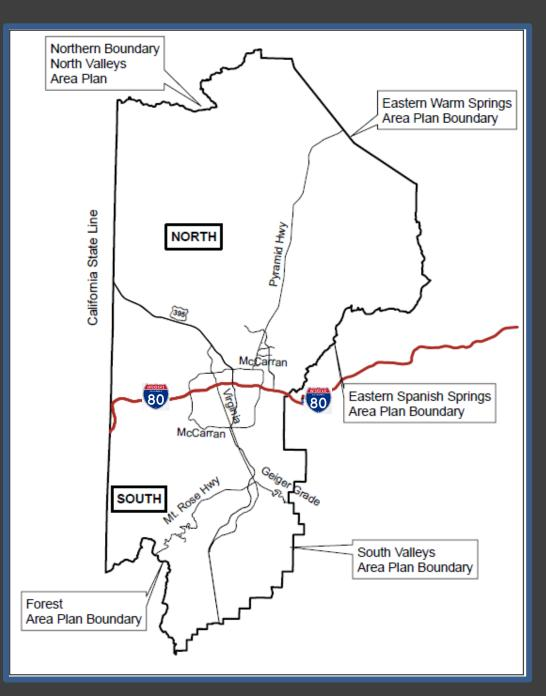
10 Year Regional Road Improvements



Stonebrook Lemmon Dr Virginia Pyramid H_{Wy} Sun Valle Sparks Blvd McCarran Loop 80 MillTeminal 80 Keystone Plumb McCarran თ Virgin

2017-2021

2022-2026



North and South Service Areas Defined by Area Plan Boundaries and Separated by I-80

6th Edition Impact Fee Rates



Description	North Service Area	South Service Area		
1 st 10 Years Capacity Related RTP projects	\$427,729,055	\$301,352,036		
Other Funding Sources	(\$324,445,934)	(\$228,584,992)		
RRIF Share by Service Area	\$103,283,121	\$72,767,044		
VMT Growth by Service Area	322,046	232,352		
\$/VMT for RRIF Share	\$320.71	\$313.18		

RRIF Share (\$) / VMT Growth = \$/VMT Rate

Proposed 6th Edition and Current 5th Edition RRIF Fees Comparison



		Draft 6th Edition			5th Edition Year 3 Indexing						
RRIF Input Variables		North		South		North		South			
Average Trip Length (Mi)		2.79		2.64		2.87		2.82			
RRIF Share of CIP		\$103,283,121		\$72,767,044		\$65,394,800		\$100,474,800			
VMT Growth		322,	322,046 232		352	258,081		350,027		Difference 6 th vs 5 th Ed	
RRIF Cost per VMT		\$320.71		\$313.18		\$267.58		\$303.11		\$53.13 \$10.07	
Development Type	Unit Size	VMT North	6th Ed RRIF North	VMT South	6th Ed RRIF South	VMT North	5th Ed RRIF North	VMT South	5th Ed RRIF South	North	South
Single Family	Dwelling	15.03	\$4,820	14.22	\$4,453	14.93	\$3,995	14.67	\$4,447	\$825	\$7
Multi Family	Dwelling	10.23	\$3,281	9.68	\$3 <i>,</i> 032	9.70	\$2,596	9.53	\$2,889	\$685	\$143
Retail & Restaurants	1000 SF	22.94	\$7,357	21.71	\$6,799	26.69	\$7,142	26.23	\$7,951	\$215	\$1,151
Warehouse	1000 SF	1.77	\$568	1.68	\$526	3.73	\$998	3.66	\$1,109	\$430	\$583

RRIF General Administrative Manual



REGIONAL ROAD

GENERAL ADMINISTRATIVE MANUAL

6TH EDITION

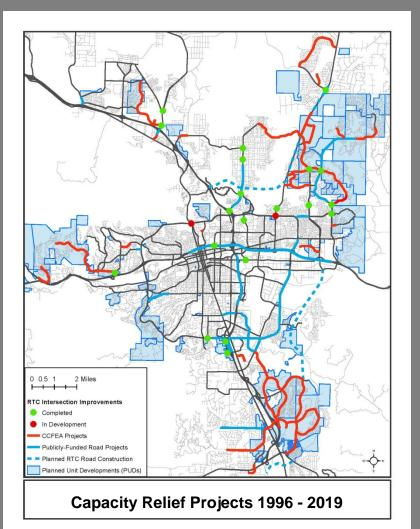


IX. Exemptions – State Buildings

X. Impact Fee Offset Agreements Timing

Roadway Improvements 1996-2019



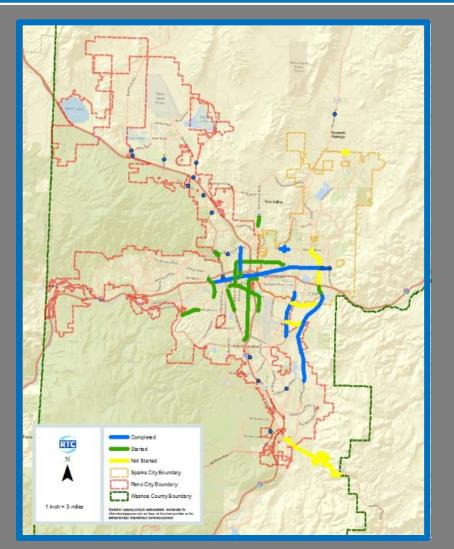


Regional Road Capacity Improvements through the RRIF Program

\$ 204 M Developer Built
\$ 99 M RTC Built RRIF Revenue
\$ 303 M Capacity Improvements

5th Edition RRIF Capital Improvement Plan





<u>Complete</u>

Southeast Connector (Veterans Pkwy) 4th/Prater BRT McCarran/North Virginia Intersection Pyramid/McCarran Intersection Sutro Multimodal Kietzke Ln Multimodal SE McCarran Widening

<u>Underway</u>

Virginia BRT Keystone Multimodal Oddie/Wells Multimodal Sparks Blvd Widening Plumb Ln Multimodal Mill St/Terminal Multimodal

Future

Geiger Grade Widening Mill St Extension Pembroke Widening

Questions?



Julie Masterpool, P.E.

RTC RRIF Program Manager jmasterpool@rtcwashoe.com

Dwayne Smith, P.E.

Division Director of Engineering/Capital Projects

desmith@washoecounty.us

Mitch Fink, EIT

Washoe RRIF Administrator/Engineer Manager

mfink@washoecounty.us